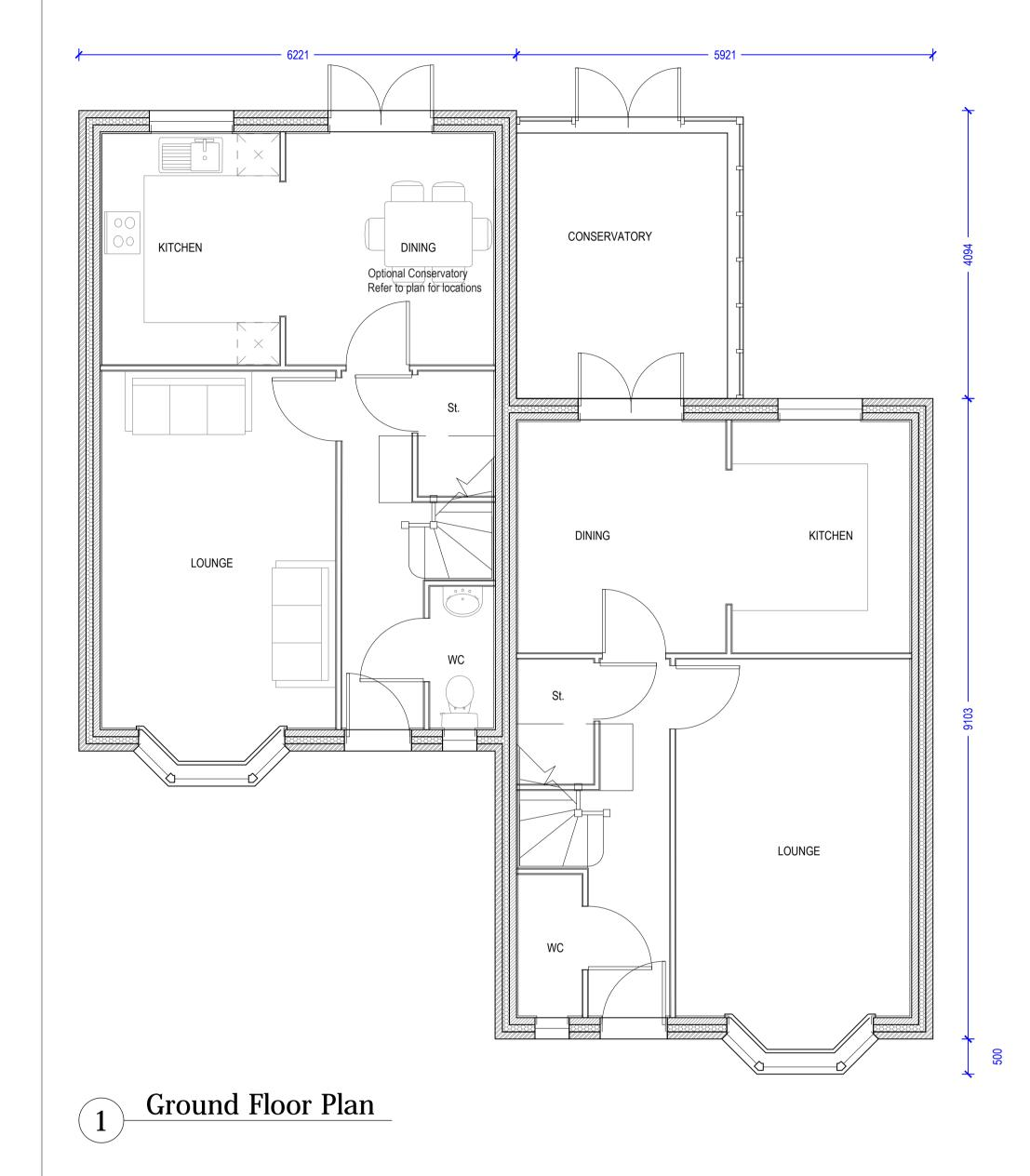
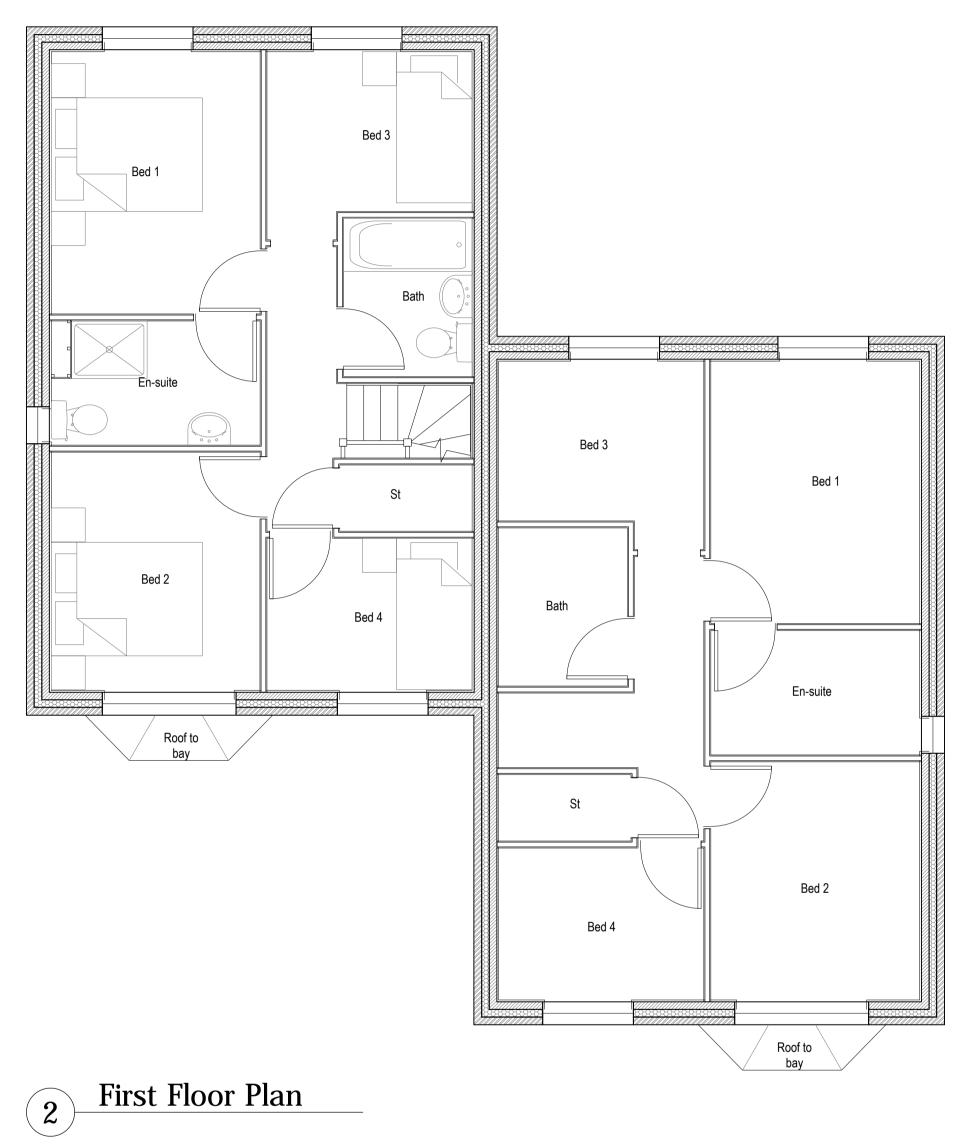

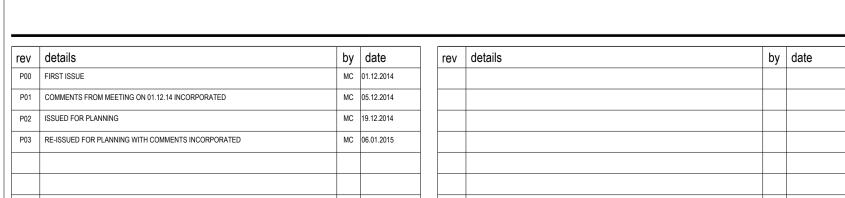
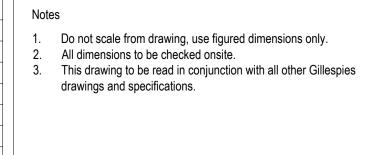
Received 06/01/15



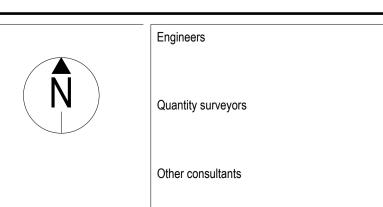








Ordinance Information shown is reproduced from Ordinance Survey material with the permission of Ordinance Survey on behalf of the Controller of Her Majesty's Stationary Office @ Crown Copyright. Unauthorised reproduction infringes Crown Copyright and may lead to prosecution or civil proceedings. License No. 1000 17362



NAME Address 01 Address 02 PH/FAX	Project title UTTOXETER-PENNYCROFT	Drawing number M5242-2120			
		Drawing Status PLANNING		Revision	
NAME Address 01 Address 02 PH/FAX					P03
	Drawing title	Date	Scale	Drawn	Checked
NAME Address 01 Address 02 PH/FAX	HOUSE TYPE 11	15.10.2014	1:50 @ A1	MC	MS
	PLANS	© copyright GILLESPIES LLP, all rights reserved			

